

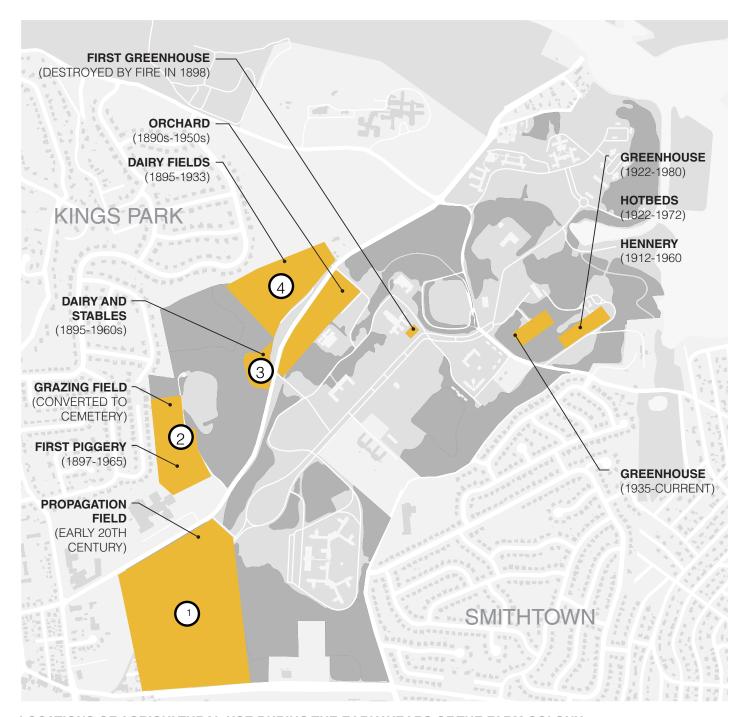


1915

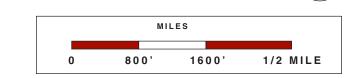




1917



LOCATIONS OF AGRICULTURAL USE DURING THE EARLY YEARS OF THE FARM COLONY.



## EXISTING CONDITIONS AT THE SOUTHERN FIELDS

## LEGEND

WOODED

OPEN

PAVED PARK ROAD / PATH

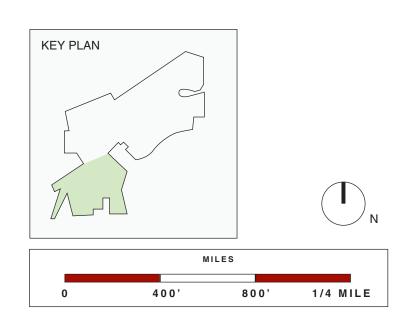
ROAD

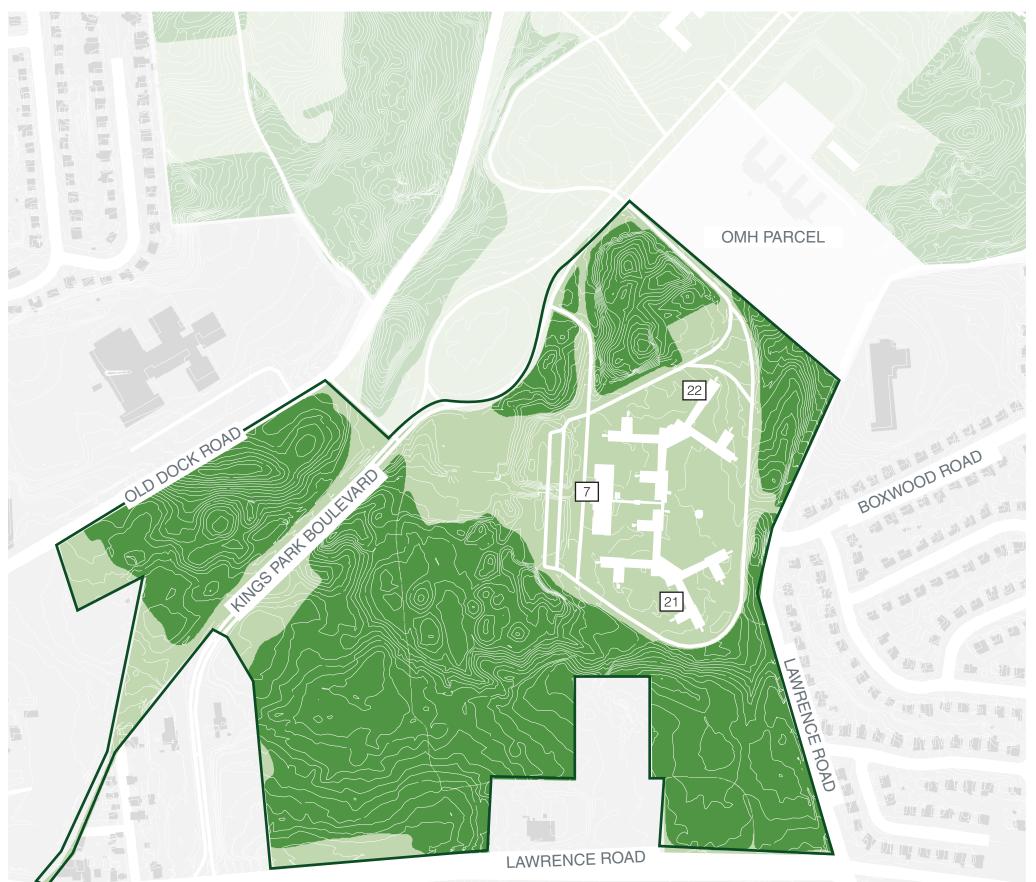
MASTER PLAN AREA BOUNDARY

7 MEDICAL AND SURGICAL BUILDING

21 POWER PLANT

22 INPATIENT WARD



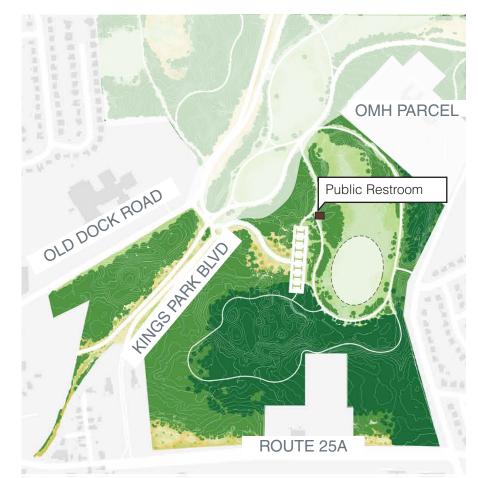


## ALTERNATIVE 2 ALTERNATIVE 3 ALTERNATIVE 4



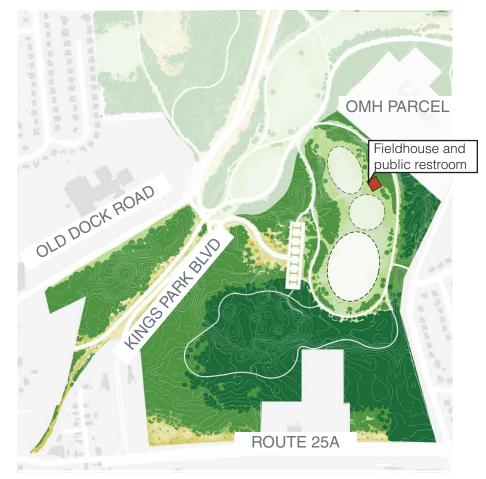
Alternative 2: Reuse Building Footprints for New Parking Lot, Multi-use Field; Protect and Expand the Existing Woodland

- Remove buildings 7, 21, and 22 to construct new passive use fields and parking lot in former building footprint.
- Protect and exapand existing woodland



Alternative 3: Reuse Building Footprints for New Parking Lot, Multiuse Field, and Public Restroom; Protect and Expand the Existing Woodland

- Remove buildings 7, 21, and 22 to construct new multiuse fields, public restroom and parking lot in former building footprint.
- Provide expanded amenities including a play area, splashpad, dog park, and fitness area
- Protect and exapand existing woodland.



Alternative 4: Reuse Building Footprint for New Equestrian Center

- Remove buildings7, 21, and 22 to construct new multiuse fields, public restroom and parking lot in former building footprint.
- Provide a fieldhouse for to support active recreational activities
- Provide expanded amenities including a play area, splashpad, dog park, and fitness area
- Protect and exapand existing woodland.



Note: Alternative 1 is the "Status Quo". For an in-depth discussion of alternatives and preferred alternatives selection see the FEIS narrative.





## PROPOSED PROGRAMS IN THE SOUTHERN FIELDS



**PARKING** 



**BIKE PATHS** 



UNIVERSALLY ACCESSIBLE PLAYGROUND



PUBLIC RESTROOM



DOG RUN



**HEALTH AND FITNESS STATIONS** 



JOGGING AND WALKING PATHS



**ACTIVE RECREATION** 







